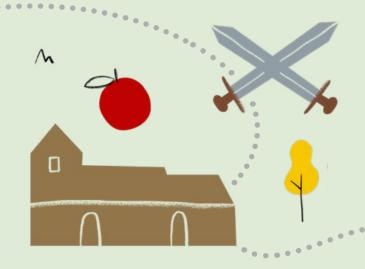
## **EXPLORING** YORK



## Millennium Bridge to **Designer Outlet trail**





**Distance** 3 miles

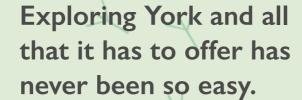
Est. Time I-I:30 hrs

If you're planning to travel to, from and through York we want to make sure you have access to travel information that will help keep you safe and be able to plan your journey.

You can explore information about active travel and its benefits by downloading our Cycle route maps, Walking Guides and information on our popular Urban Cycle Skills Sessions at www.itravelyork.info


For further information on how to explore York safely go to www.visityork.org





We've routes for all ages and abilities, ready and waiting for you to explore.

Whilst you're out and about, remember let's be respectful and patient of others. Let's keep as safe as possible by following social distancing measures.







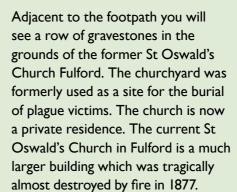








### The Old St Oswald's Church





#### **Fulford Ings**

Fulford Ings is a nationally important wetland with extensive areas of rushes and sedges, with large patches of common bistort and meadowsweet. Roe deer can often be seen feeding here, whilst birdlife includes Chiffchaff, Willow Warbler, Whitethroat and Great Spotted Woodpecker.





#### **Danesmead Wood**

Danesmead Wood is a small woodland with numerous trails which are well worth exploring. The woodland is managed by the Friends of Danesmead Wood. The wood is particularly colourful in the spring with foxgloves, bluebells and forget-me-nots growing in abundance.



#### The Designer Outlet & Fulford **Community Orchard**

The Designer Outlet was built in the grounds of the former Naburn Hospital and is now a very popular shopping destination. An adjacent orchard which used to supply the hospital with fruit still exists and is open to the public. Fulford Community Orchard as it is now known contains many old varieties of plum, damson, pear and apple.



Millennium Bridge

Did you spot any birdlife

on your walk? O Blackbird

O Blue tit O Bullfinch

O Chaffinch

O Chiffchaff

O Goldfinch

O Great tit

O Great-spotted

woodpecker

If you look carefully beside the bridge you'll find

the remains of a narrow gauge railway which was

transported people across the river for many years.

**Tawny Owls** 

If you visit the Millennium Bridge

at night, you're likely to hear the striking calls of tawny owls

roosting in nearby trees. They

mostly call during autumn and winter and male and females may

in places with old trees.

O Greenfinch O House martin

O Robin

O Swift

O Swallow

O Vulture!?

O Whitethroat

O Willow warbler

perform a duet. Tawny owls nest in tree cavities, so are only found

formerly used to transport supplies for Fulford Barracks via the river. Before the bridge, ferries

# Millennium Bridge to Designer Outlet trail

1 Start

the city centre.

Start from the Fulford side of the Millennium Bridge. Follow the footpath heading south away from

The footpath passes
Danesmead Wood. It is
worth spending a little
time to explore the trails
running through
this woodland.
The Friends of
Danesmead Wood
look after this site.

2

The footpath has a sharp left turn followed by a sharp right turn at this point. Continue walking parallel to the river.

The footpath passes an old church which has now become a private residence.



Upon reaching St Oswald's Road walk straight ahead along a gravel track which leads into Fulford Ings.

1

4

Where the footpath forks turn right and walk towards a building where the University of York Boat Club stores its boats. Turn left upon reaching the boat club building.

The footpath runs through Fulford Ings, a nationally important wetland wildlife site. Roe deer can sometimes be seen feeding here.

This is a great place for a picnic. A table for picnickers can be found here.



Where the path diverges follow the footpath which runs closest to the riverside.



The footpath passes under the A64 Outer Ringroad.

Bishopthorpe
Palace, the
official home
of the Archbishop of
York, can be clearly
seen on the opposite
bank of the river.



At this point the footpath turns left and follows a ditch heading east.



At the end of the meadow the footpath turns to the right and then proceeds to run parallel to a long fence.



Just before reaching a small stone plaque the footpath turns to the right and passes through a narrow gap in the hedge.

Turn left at this point and walk towards the car park.

